

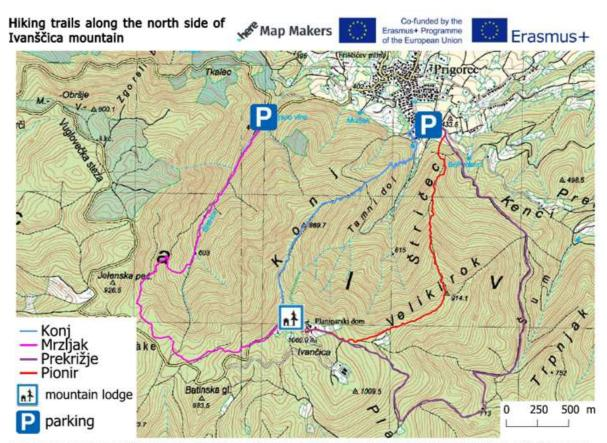


# RESULTS OF THE ERASMUS+ PROJECT "HERE Map Makers"



Srednja škola Ivanec created a digital map of hiking trails along the north side of Ivanščica mountain:

 $\frac{\text{https://www.mapillary.com/app/?lat=46.17726953157026\&lng=16.108100609695157\&z=9.8086045}}{70419604}$ 



This project has been funded with support from the European Commission. This creation reflects the views only of the author, and the Commission cannot be held responsible for any use which may be made of the information contained therein.




















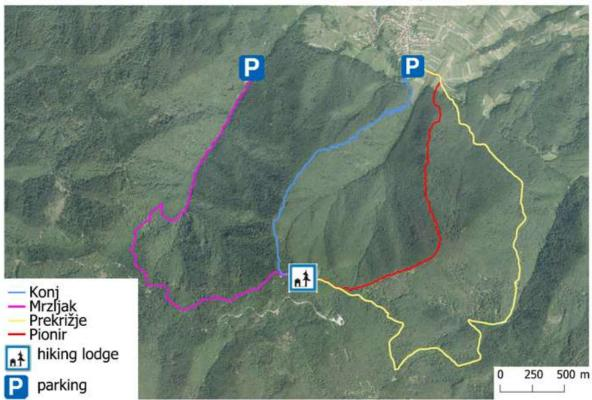


Hiking trails along the north side of Ivanščica mountain Makers



Co-funded by the Erasmus+ Programme of the European Union





This project has been funded with support from the European Commission. This creation reflects the views only of the author, and the Commission cannot be held responsible for any use which may be made of the information contained therein.



















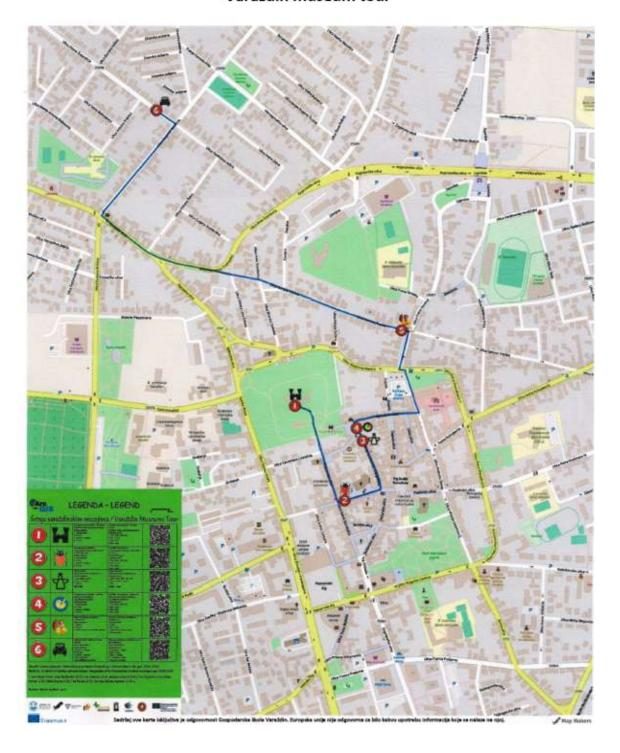





Gospodarska škola Varaždin created digital maps of walking museum tour and restaurants and hotels in Varaždin:

https://mail.google.com/mail/u/1/

## Varaždin museum tour

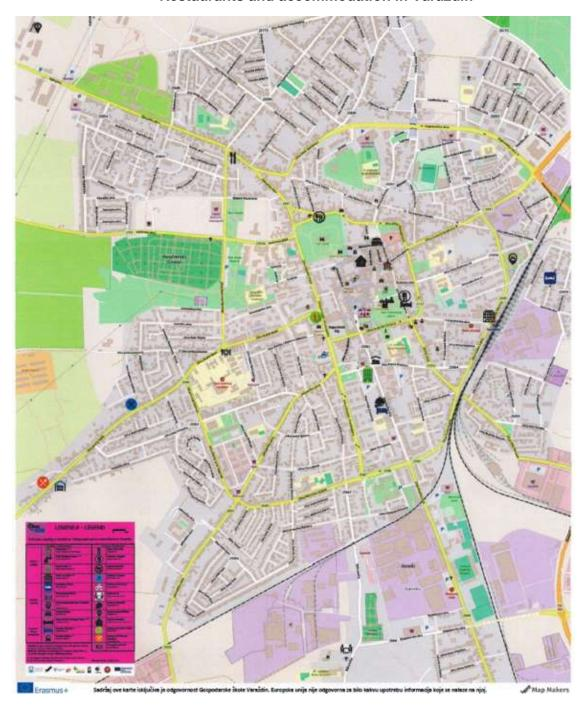






https://arcg.is/1WLKXf

# Restaurants and accommodation in Varaždin









Geodetska škola Zagreb created a digital map of defibrillators in Zagreb:

https://xyz.here.com/viewer/?project\_id=ac70c786-d515-4b58-85f9-d054f7c027a9



# Map of defibrilators in our town










Liceo Scientifico e Linguistico "O. Tedone" from Italy created digital maps of monuments in Bari and in Andria:

https://xyz.here.com/viewer/?project\_id=f61f8bed-7085-4521-a261-5c91fcca1023





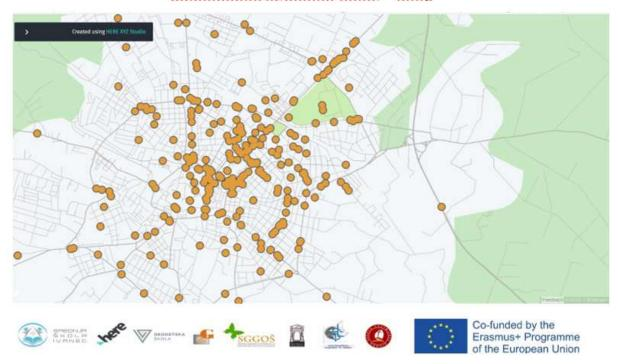


https://xyz.here.com/viewer/?project\_id=836d685d-cfcd-47a3-a3de-9467bac25b0f





# Monuments in Andria town - Italy



This publication [communication] reflects the views only of the author, and the Commission cannot be held responsible for any use which may be made of the information contained therein.





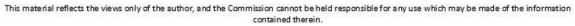



Liceum Przymierza Rodzin from Poland created digital maps about the history of 4 nationalities, which left trace in Warsaw:

# https://arcg.is/v8jeq

#### Italian route in Warsaw









# https://arcg.is/WzvvW

#### French route in Warsaw



This material reflects the views only of the author, and the Commission cannot be held responsible for any use which may be made of the information contained therein.





## https://arcg.is/115HSa

# Swiss route in Warsaw



This material reflects, the views only of the author, and the Commission cannot be held responsible for any use which may be made of the information contained therein.

#### https://arcg.is/10bmbu

## English route in Warsaw



This material reflects the views only of the author, and the Commission cannot be held responsible for any use which may be made of the information contained therein.







Srednja gradbena, geodetska in okoljevarstvena škola from Slovenia created a digital map of walking tour to the Ljubljana Castle:

https://www.mapillary.com/app/?lat=46.048345620483516&Ing=14.508267409641018&z=17&pKey =KHH2tXMrM0dfckfvk6rNbw









# Walking tour to the Ljubljana Castle

















This material reflects the views only of the author, and the Commission cannot be held responsible for any use which may be made of the information







IES Sefarad from Spain created a digital map of places with access for people with disabilities in Toledo:

https://xyz.here.com/viewer/?project\_id=91eacfad-175d-42b1-aacd-32d604ef775b

